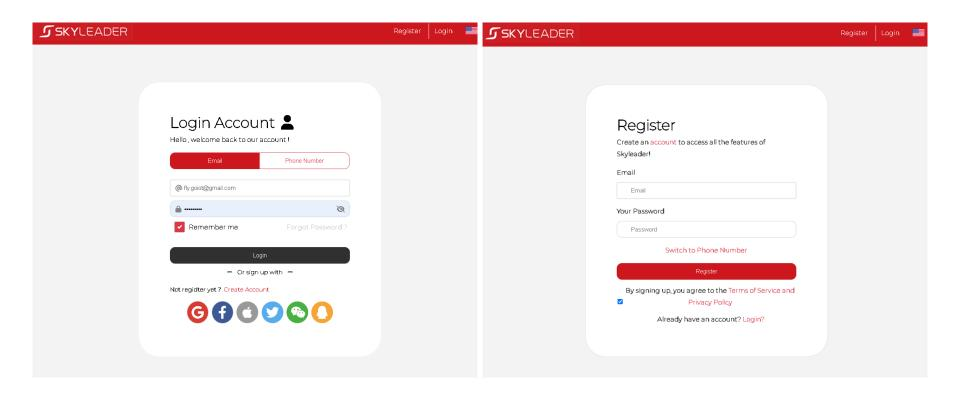
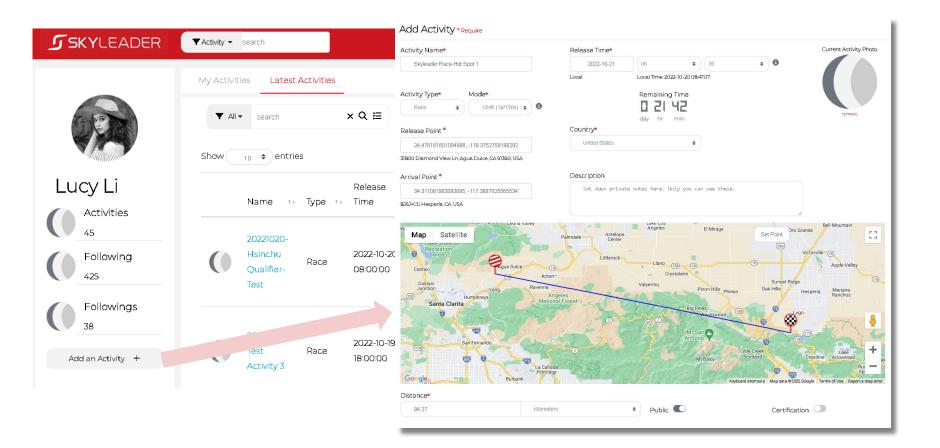
Skyleader 3.0 Website

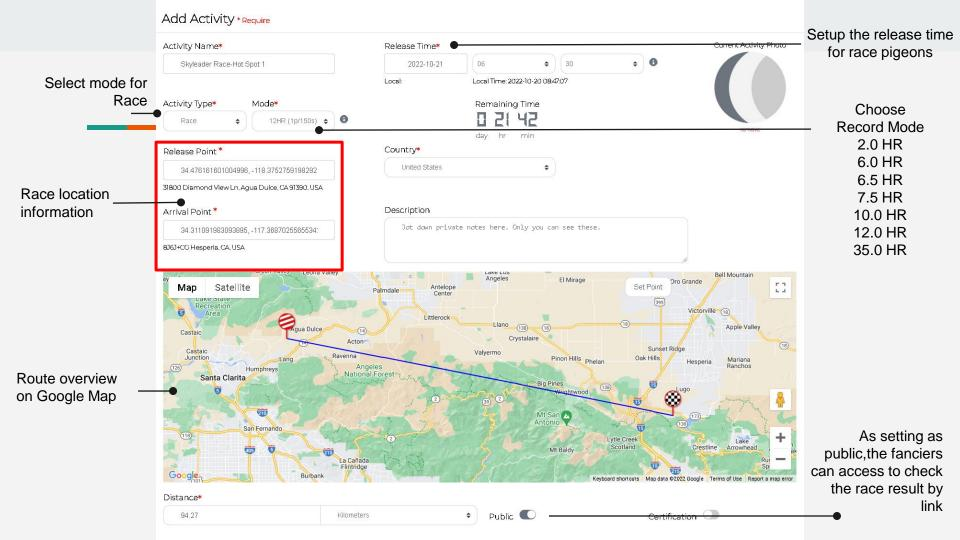
2022/11/02



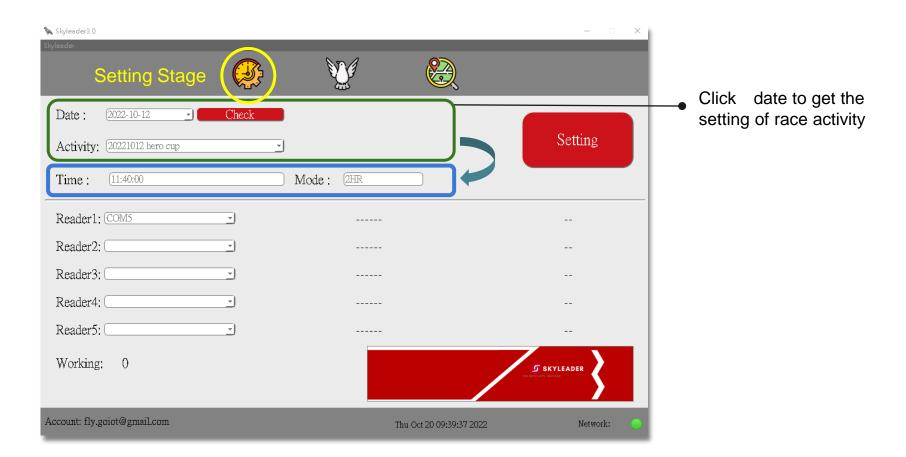
Login Page



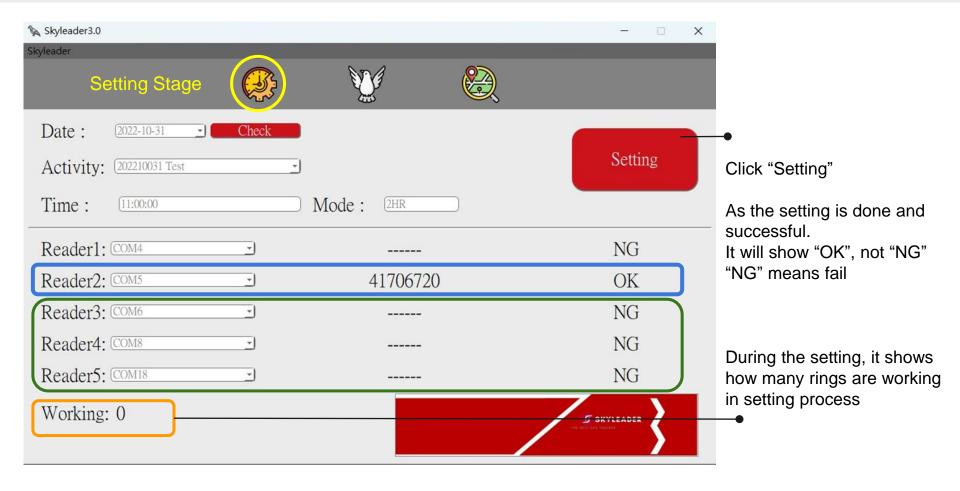


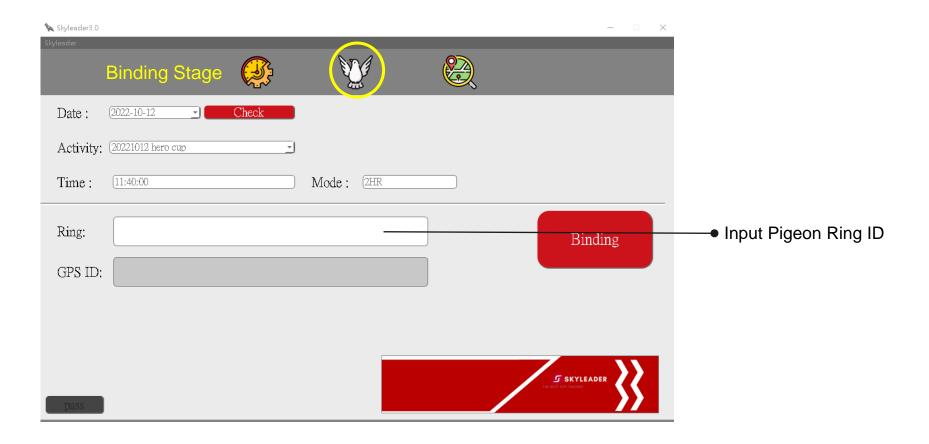


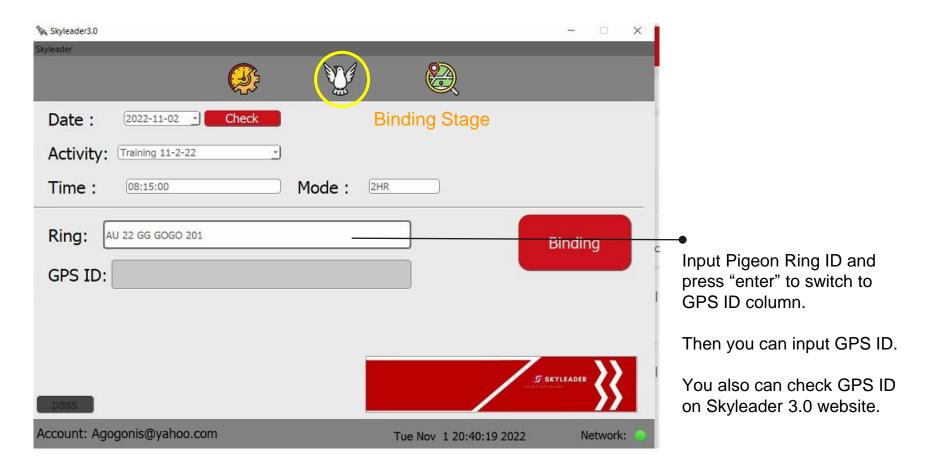
Step 1. Setting GPS Ring before Release Pigeons

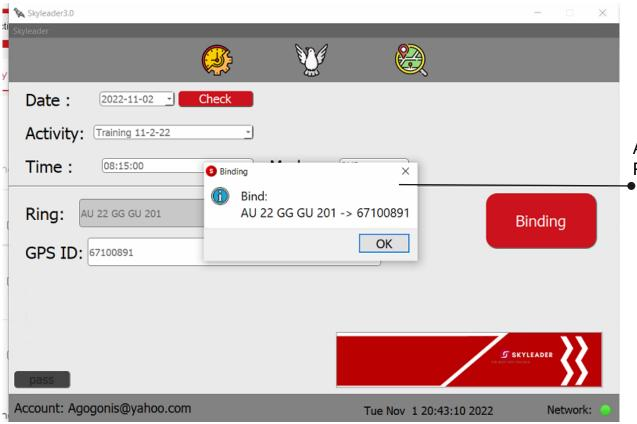


Step 1. Setting GPS Ring before Release Pigeons

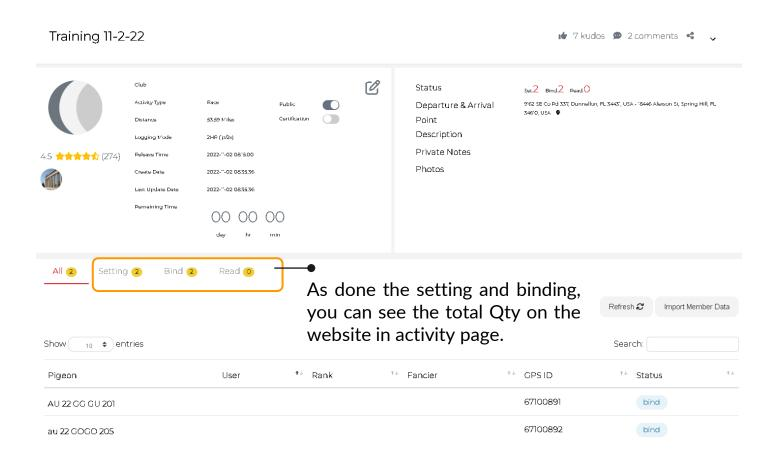








As binding is done, you can see Pigeon ID binding to GPS ID.

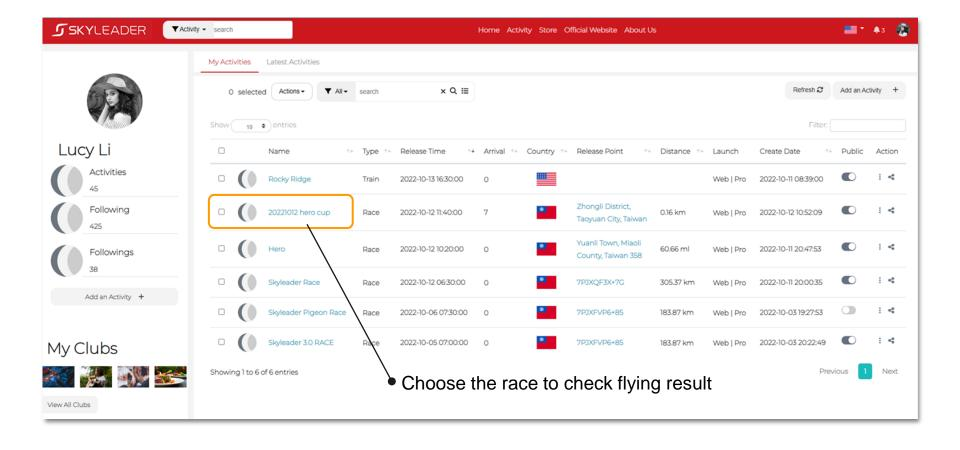


Step 3. Reading Pigeon ID with GPS Ring

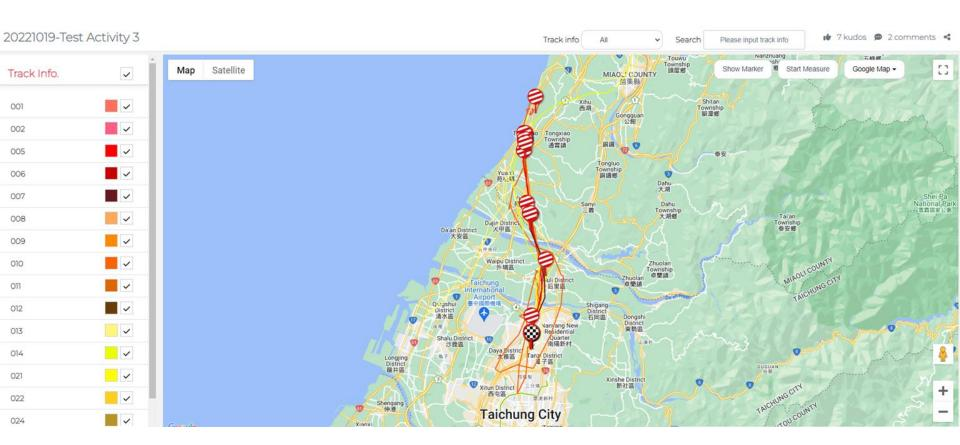


After all data collected from GPS rings, all the flying route will be visible on Skyleader 3.0 website

Step 4. Checking Pigeon Flying Result



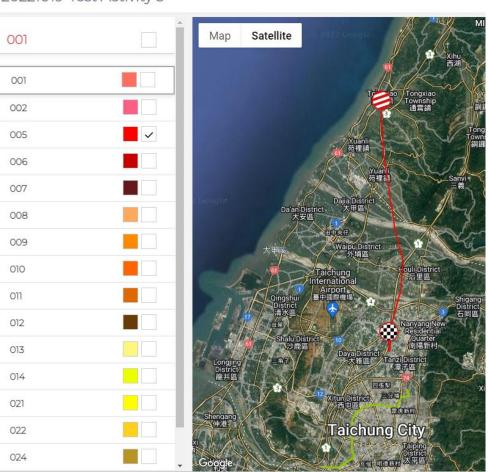
Flying Route Overview: Multi-Route



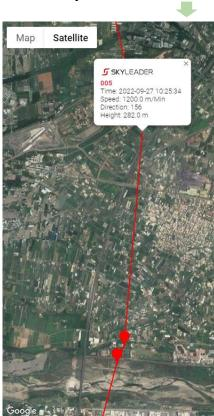
SKYLEADER ▼ Activity ▼ search

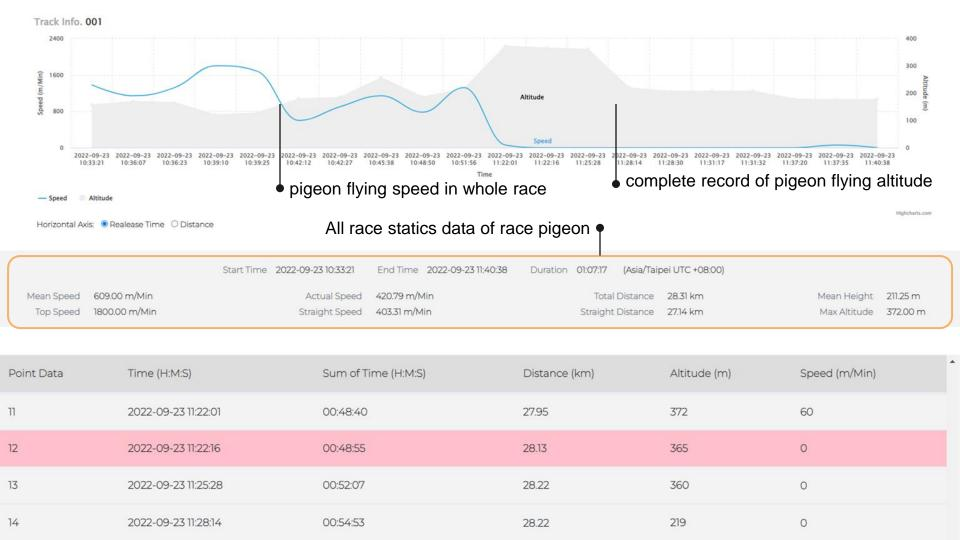
Single Ruote Overview

20221019-Test Activity 3

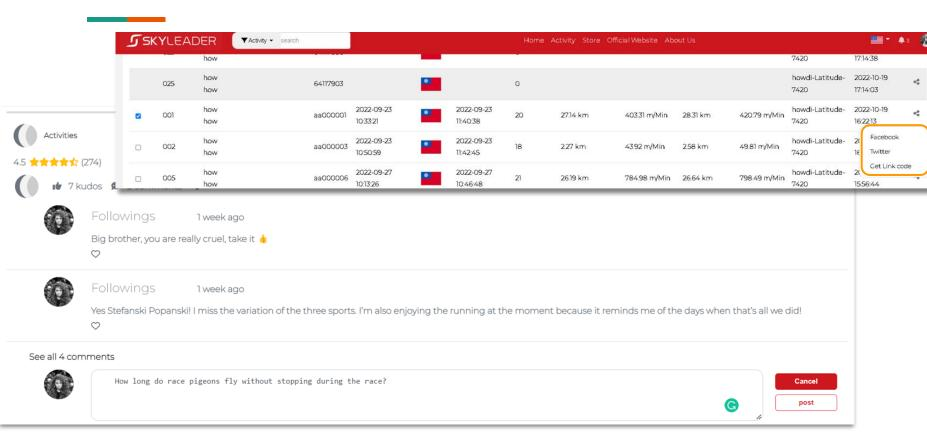


Check the building by Map Mode Check nature environment by Satellite Mode Map Satellite Taian Ser Liufen Rd Po J SKYLEADER LIHPAO Disco Time: 2022-09-27 10:25:34 Speed: 1200.0 m/Min di Lihpao 麗寶國際賽車場 月眉糠廠 店後莊 😉 五甲六 中和莊 門前田 中38 型頭標 舊社 三張型 Fangliao Rd

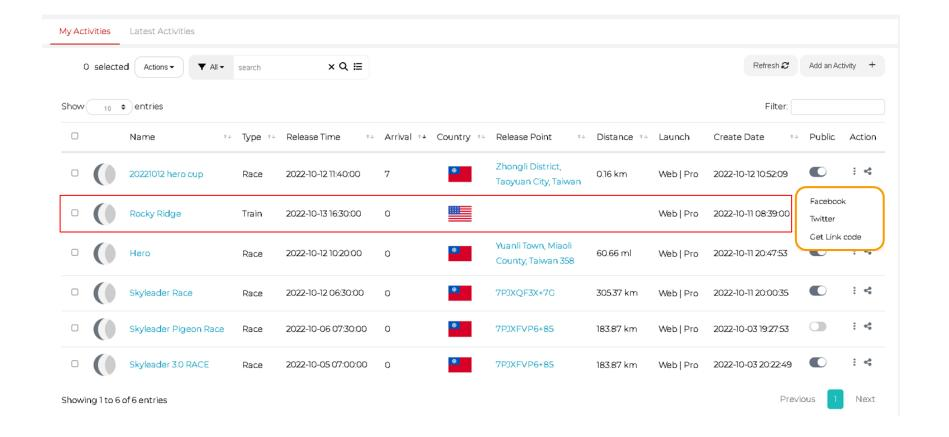




Online interaction with other fanciers



Share the race result to all the members by link



Before

Pigeon Ring



Clock Band (RFID)



Wing Identify (Stamp)



